

Department of Census and Statistics in collaboration with Ministry of Disaster Management, Sri Lanka



Implementation of Disaster Related Statistics Framework of Sri Lanka

16th TWG meeting on disaster-related statistics on Wednesday, 30th March 2022

Presented by:

Ranjith Weerasekara Statistical Officer

Statistical Unit State Ministry of Disaster Management Sri Lanka.



Establishment of Institutional Structure:

- Establishment of a DRS unit affiliated with the Cartography Division of DCS
- Establishment of a Environment Statistics unit affiliated with the Agriculture Statistics Division
- Establishment of a Statistics Unit in the Ministry of Disaster Management and attachment of a Technical Officer from the Census Department.

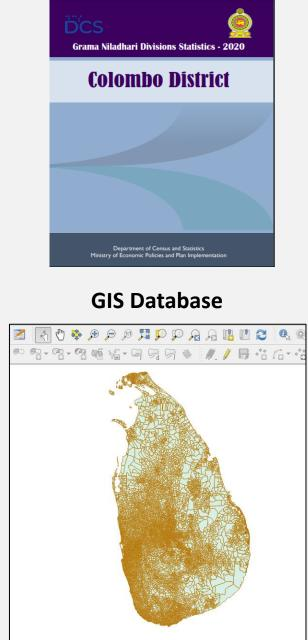
Capacity development program:

- Awareness of higher level officers of the DCS regarding DRSF
- Awareness of District Officers and field officers of the DCS and DMC, NDRSC, NBRO, MET dept, ICTA regarding DRSF with the collaboration of WFP, ESCAP APCICT virtual Academy and AIT, Thailand.

Recent achievements: GN Information Database



Questionnaire **GNI 2020** ජන හා නිවාස සංසංඝනය - 2021 ගුාම නිලධාරී කොට්ඨාසය පිළිබඳ මූලික කොරතුරු - 2020 ජනලේඛන හා සංඛ්යාලේඛන දෙසාර්තමේන්තුව සාලේ, කොට්ඨාසය තුළ උපලේමක ඇතරං A. කොටස: හුම නිලධාරී සොට්ඨාසය හදුනාගැනීමේ කොරතුරු Al ogen av Edifialma : A2 gued. emoldance : ුපලේමහයේ පුෂ්නවලට පිළිතුරු සටහන් කළ යුතු ආශාරය ලබා දී ඇති පිළිතුරු කිහිපයක් අතුරින් එකක් හම් එම පිළිතුරට අදාළ කෝක ආකය නව කරන්න. උදා: ක්ෂී පූරුෂ භාවය පුරුස - (1) ස්තී - 2 පිළිතුර ලෙස කේන ඉංක කිහිපයක් කව කිරීමට ඇති අවස්ථාවලදී අදාළ හෝන ඉංක සියල්ල කව කරන්න. ces : C32 am C33 gadm B. කොටස: ආම නිලධාරියා පිළිබඳ තොරතුරු B1: ශුමේ නිලධාරිගේ මුලකුරු සමග තම :... B2: ජාතික හැඳුනුම්පත් අංකය B3: ක්සි පුරුෂ හාවය : gója 1 ස්වී) 2 B4: රාජකාරී ලිපිසාය (ලාම නිලධාරී කාර්යාලයෝ: ... B5: (a) සම්බන්ධ කර ගත හැකි ස්ථාවර දුරකරන ආකයක් 0 (පුළේපීය කේත අංකයද සමග) (b) සම්බන්ධ කර ගත හැකි ජංගම දුරකථන අංශයක් 0 Bé: යාම නිලධාරී කාර්යාලය පිහිටා ඇත්තෝ යුා.කි. කොව්ධාසය තුළද? 80 - 1 thath -B7: මෙම සංෂි කිලධාරී කොට්ඨාසය බහුගේ/ඇයගේ නිසාය යුගනි. කොට්ඨාසයද? ර.වි - 1 20129 - 2 B3: හාම නිලධාරිගේ භාෂා කතා කිරීම/කියවීම හා ලිවීමේ හැකියාව පහත වගුවේ සටහන් කරන්න, සාසා කිරීම තියවිම හා ලිව්ම රාකාව හැකිය නොහැසිය තැතිය භාගැසිය Boorg 1 2 1 2 1000 1 2 2 1 p.88 2 1 2 1



Contents Preface..... Acknowledgment List of Tables... VIII List of Figures ... Introduction.... 5 2.1 Transport..... 2.2 Health 11 2.3 Education .16 2.4 Communication20 2.5 Facilities provided by local government 24 2.6 Other Facilities 31 Threats spread over the Grama Niladhari (GN) Division 3.1 Prevalence of Drugs as a menace in the Grama Niladhari (GN) Division..... 3.2 Prevalence of Alcohol as a menace in the Grama Niladhari (GN) Division 37 Availability of Traditional Handicraft Industries 4. Information of economic activities 40 6.1 Major economic activities involved..... ...40 6.2 Information of major Irrigation Schemes used for Paddy and Other Crops 6.3 Information of abandoned government reservations can be cultivated..... 6.4 Availability of Supportive Centres/Institutions for Agricultural, Livestock & Fisheries activities43 Information of the places which provides basic facility..... ...47 7. Information of Government beneficiaries 49 8

Contents

Recent achievements: GN Information Database



5. Disasters faced in last 10 years

Table 5.1 Number of Grama Niladhari (GN) Divisions by type of the disaster and by Divisional Secretariat (DS) Division

							Туре	of th	e Disa	ster						
District and DS Division	1	2	3	4	5	6	7	8	9	10	11	12	13	14	15	16
Colombo District	181	13	81	317	109	9	6	0	33	14	146	19	14	85	29	87
Colombo	14	0	0	16	5	0	0	0	0	3	0	0	0	11	0	10
Kolonnawa	40	0	15	37	15	0	0	0	0	5	7	5	0	9	2	0
Kaduwela	30	0	6	20	0	0	0	0	0	0	4	0	0	7	0	15
Homagama	11	0	4	49	9	0	0	0	8	0	28	0	3	7	1	15
Seethawaka	36	3	23	27	24	0	0	0	15	0	23	7	5	10	15	2
Padukka	15	9	11	29	17	7	6	0	6	0	18	3	6	5	0	5
Maharagama	3	0	7	29	11	0	0	0	2	0	10	1	0	3	1	6
Sri Jayawardanapura Kotte	0	0	1	11	0	0	0	0	0	0	18	1	0	1	1	1
Thimbirigasyaya	0	0	0	6	1	0	0	0	0	0	7	0	0	5	0	7
Dehiwala	0	1	2	11	2	0	0	0	0	1	5	0	0	0	1	1
Ratmalana	5	0	0	8	3	0	0	0	0	0	2	0	0	2	2	3
Moratuwa	20	0	1	41	15	0	0	0	1	5	1	2	0	22	4	0
Kesbewa	7	0	11	33	7	2	0	0	1	0	23	0	0	3	2	22

Type of the Disaster

1.	Floods	9.	Damage caused by other wild animals
2.	Landslides	10.	Fires
3.	Candle crashes	11.	Canal over flooding
4.	Storms/hurricanes	12.	Sinking/building cracks/earthquakes
5.	Lightning struck	13.	Drying of water springs
6.	Drought	14.	Noise pollution/Air pollution/Water pollution due to industrial/project implementation
7.	Rolling stones	15.	Other
8.	Damage caused by wild elephants	16.	No Disaster

A GN Division may have experienced different type of disasters during the period of 10 years before the data collection in 2020. The above Table 5.1 indicates aggregated statistics for DS Division level and one GN Division may have faced more than one disaster therefore total does not equal to 557. Majority of GN Divisions reported storms/hurricanes, floods and Canal over flooding. etc.

2. Availability of Basic facilities

This section presents the information on the availability of basic facilities within the GN Division and on the distance to the nearest location where the basic facilities are available. Data collects on six facilities as follows:

1. Transport

Public transport (bus) start/end destination, railway station, three -wheel park, boat/ferry jetty, road which transport buses/ vans/ lorries across or near the GN Division

2. Health

Government or private hospital, government or private dispensary, maternity clinic/ baby clinic, MOH's office

3. Education

Government or private school which offers classes for A/L, government or private school offering classes for O/L, kindergarten/ pre-school/ early childhood development centre

4. Communication

Government post office/ sub post office or agency post office, Vidhatha Centre/ Nena Sala Centre, communication centre

5. Facilities provided by Local government

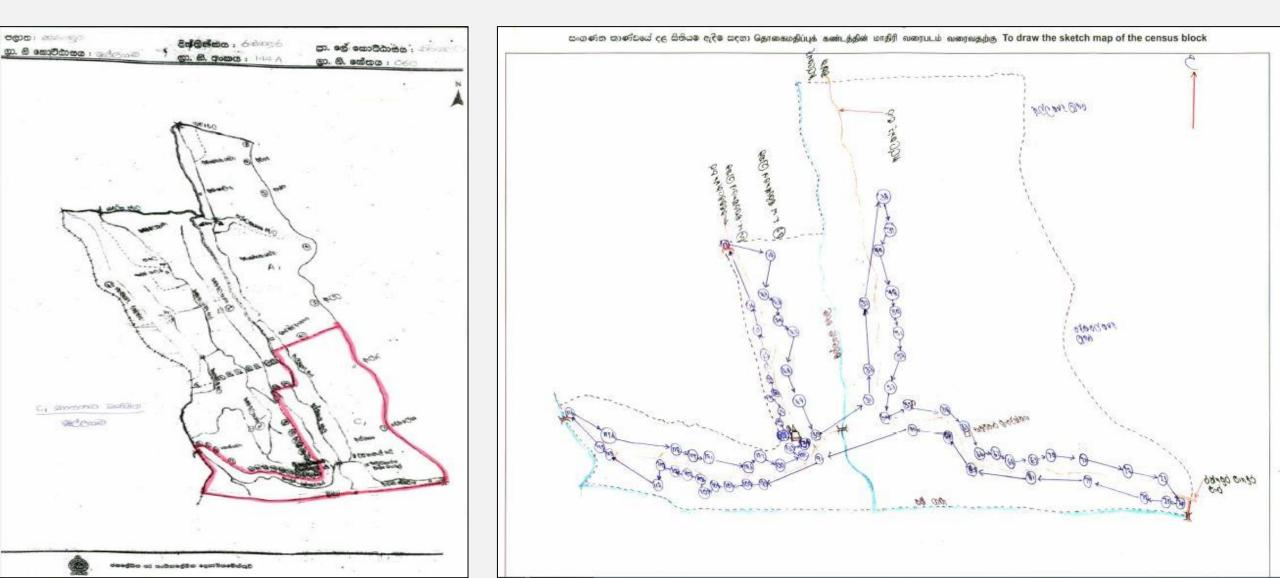
Public playground, Children park, Praja Shalawa, Public Library/ Reading Room, Cemetery, Marketplace/ Fair/ Public Store

6. Other facilities

Branch of government or private bank, Filling station, Police station, DS office, Local government office

Preparation of New Census Blocks Digital Map Using GIS Technology

Pre listing Census of Population and Housing 2011



CB - Pre listing form Census of Population and Housing 2011

குடிசன	ா, வீட்டுவசதிகள் is of Population த ்றை முன்	ංගණතය. 2011 - ශු ලංකාව r தொகைமதிப்பு, 2011 - இலங்கை and Housing, 2011 - Sri Lanka rநிரற்படுத்தும் படிவம் The வைன் வன்டி கரா நூல் பெக்க தொகை		
0 ພະລະອາດ ຫນະກົບລະອຽກເຫຼດອິສອີ ຖະຫລ ຜູ້ຫຼາຍລະຫຼາຍໃນປີ ລະຫະ ປະການເຮັດສາຍ Census Block Identification Number	499	ອັຟອວຜ ອັຟຫຼາຍ Description	రేజరు దిళిన ఇర్రాంగిత జయితోవడం No. of Units	C1010062
VI පළාප හා දික්ෂිවේනය ගැනානොහැඩා ගැනේහාන්	91	1 නිවාස ජනත ක්.ලි.4 දෙලනත් Housing Units	/101	0369
2 ძირ დარას მერელს მწყზეონკიზეზაზე Poling Division	153	2 claim shatdhim aulta callock sant Collective Living Quarters	/001	0003
3° gual gual and and balles	09	3 citiza aces ances doinn autochusikong acquis migrath Non Housing Units	033	0007
D.S./A.G.A. Division H gr. 5. concurso or out one the second of the sec	060	4 George Georgiase Total } 1+2+3	135	0379
 ს5 ლით I თათმთ 2 დაწა 3 სიდ	۸ ۵۹ ۵۱	5 ecciónicases São data creira (64 dic) e aria a alturar gruph/deligu(g0ant shar expendent reter No. of Units with Agricultural Operators (Code 1 in col 6 Sico activementa disujarentes) data arian (6 delidus exagiGarglement shar expendent networks No. of Units with persons engaged in fishing industry 7 militaria encos proban acujar evocan data disurrundig Qurgempint pi-napisenseguterer exge gdistructure gološen No. of Units with Non Agricultural Economic Activities	dfaense (Streic 6A Steir gefäldig 1) 0 5 4 B ශිරදයට සෝක අංක 1) ans (Speir 6B Steir gefäldig 1) 0 0 0 (Code 1 in column 6B) erim (TA ශිරදයට සඳහන් කර ඇති) කණික් සොමාන්තියෙන (Strei 7A Steir	
Ward/VillagerEstate Ward/VillagerEstate Barmeuglicuje saltu, geneses	01	නිසට වනලක් නොමැති පුද්ගලයින් භාවිධා සලාභාව මෙම සංගන්ත තාණ්ඩය තුළ හිසට ප්ලෙස් නොමැති පුද්ගලයින් මෙඩ් සල්පිනා මාණ්ඩය තුළ හිසට ප්ලෙස් නොමැති පුද්ගලයින්		2
e சைலை வரை வரேன் பொருத்தமற்றவற்கது. வெட்டிவீடுக/ Delete inapplicable wor	rds	Are there any roofless persons in this census block? 60 mill dects 80m g/cec2or s-store app within, wanter	1. Yes 2. No	000

Pre listing form for Census of Population and Housing 2011

States -	nick 625- Link Former (mitted to a star nick) (1000-1000-1000-1000-1000-1000-1000-100		dana sata banca wanangia shatati		CONSULATION CONTRACT COLORIDATION CONTRACT MORE RECEIPTON		mine dan suya dan suyatan		and an all a sector of the sec				
a Sit Ggran egira gana Germa uni Kattler	ante quad of des egolopides dat opriese para proceso Parta Adress (Assessment og if any streat land, postal town utt.)	Oracle dealignmenter subjects automate Name of chief accupant person of data Name of chief accupant person of sharps' Substance sub- Data chief accupant person Oracle chief and spin accupant person oracle chief accupant person oracle chie	Sureu persk fran Sitte atte Cur tett uder spekte ver erne te nuter Cri en han på vere stran te nuter Unterne dør spektet stra tettere dør spektet strant menselske spektet attette også		when a stee		n utrusty-	Aposta 963 600 025 2404 025 65 enterioren est CCr Bande ofage sepaga de	al activities all 3 desires all 2 desires desires desires activit detendes indexires indexires indexires indexires	Next Agriculture Encloses Adverting Including multi-table oblammer, and dimension industries). Malling including multi-table and advector for multi-advector advector advect			
		 dat or ilk Simprüfe winnig wullt infordumräde. Anonde data Anonde data Basi un windersinge wonde. data un windersinge wonde. data un windersinge with languages. Anonde languit a forsumerial languages. Anonde languit or collective long gainer Name of chief occupant person in charge. If it is a non-tokeng with tame of tameses overein person in charge. 	 a particly, account, two, Breach, user, define a Grunnaue, increasing an and accounter of the and accounter	naugh a fhriann mi fhriangae instance of the unit the court, therpy 25 afficies websit mangy man	per National Press of Press and	and the second will add at Differing parts	the state of the state of the state of the state of the state.	share search search	denkas med bandweid Geräfernen erst werd Weiden any erst Benord e Benord e	 DQLPC IN DR. (a) WH 301 and (c) All Strandin K (and). (d) with 301 and (c) All Bandin K (and). (d) with a log of the second and an analysis of the second and the second and the second and the second and the second and the second and the second and the Bandin All and the second and the second and the second and the second and the Banding and the second and the second and the second and the second and the Banding and the second and the second and the second and the second and the Banding and the second and the factor and the second and the second and the second and the second and the second and the second and the second and the second and the second and the second and the second and the second and the second and the second and the second and the second and the second and the seco	 Albington Algorid Algorid	1- c) general another are brannen regioner eleginal inflgent data dedal. As more auritant, espain atta brends, fannang elementer others oppission, another data attactuation, and another process contend out at the unit of the fanness and branch there beam out any and factor there beam out on Manny present address families on on Manny present address families on on Manny and Branch Tange Services on other et Minney and Gaurying the	
. 1	2	3	Description Code no.		- 5A	5A 5B	-	64	68	Mining and Quarrying activity 7A		78	cide (Fee after date cary)
200	and to - creeks a address of a darage a	r estance rea	osterne	1 (2) 3		03		1 (2)	1 ②	Antes alama		00	
003		60 14++000 N	60.00 650	1 2 3	1	34	m	1 (2)	1 2	1000 0000	90	1 10 12	
600	60000 - 10000 6000 00	Geland NTH	e-isday ee	1 2 3				1 3	1 3	an work are	0.0	01	24
500		Showly read	39. 49.0	Q 2 3	04			(1) 2	1 2	and activity that are	1919	- set of	
005	BREACHANDA - ANCLA	M. M. M. I Bleve	094 400	1 2 3	0A			1 2	1 2				
606	BERRODON DO BROOMBER	1/4	84 680	1 2 3		1	00	1 2	1 2				
200	4444070-10- 1000A	54	646 6A	1 2 3	00		1	1 2	1 2				
000	DEEPERATE DO - PRODE	K. MA Comba	20 090 -	0 2 3	04		-	1 3	1 2				
800	46580 DOL 60 - 70008	8A 40000	94 400	D 2 3	O5			1 2	1 2				
ore	DEBECTURE 60 - 700mg	Called and a second	88 888	1 2 3	99	-		1 3	1 3				
011	ANDON - ON INCOME	emechy ensised in	284 40	1 2 3	54			1 2	1 3	NACION SALAN	0 0	01	
810	BEBECOON DO - ACCUB	NORMAN STRILL	Allo Max	1 2 3	03		04	1 2	1 3	20120 02603	00	02	
210	analog - recom	6.1. A410 840	640 418	3 2 3	õ			1) 3	1 2			-	
014	anoth - ourierance	M.D.S. MONST for	the see	0 2 3	00			Ð (2	1 3				
015	8888Carro 68 - 312Cart	14	5.4 5.42	0 2 3	95		01	13	1 2				
110	642hf - Od was shad	GR KIRDER	58 220	1 2 3	1000	-	99	1 3	1 3				
015	BABBCOOK - 80000	N. \$1238.7	190 00	1 2 3	05			9 2	1 2				
018	8808(0x2) - 10(CWB	I'M DIRA GRADA	1416 60	Q 2 3	06			1) 2	1 3			199	

Preparation of New Census Blocks Digital Map Using GIS Technology for 2022 Population and Housing Census


- 1. Scanned all maps drawn by GNs for the Census of population and housing 2011
- 2. Downloaded satellite images covering entire country
- 3. Created a digital map in the cartography division included geographic features considerably.



DCS

Verification of Grama Niladhari Division(GND) Boundaries and Geographic Features of Maps in the Field and Demarcation of the Census Blocks.

- GND boundaries were checked, corrected and certified
- Geographical Features were checked, corrected and certified



Demarcation of Census Blocks



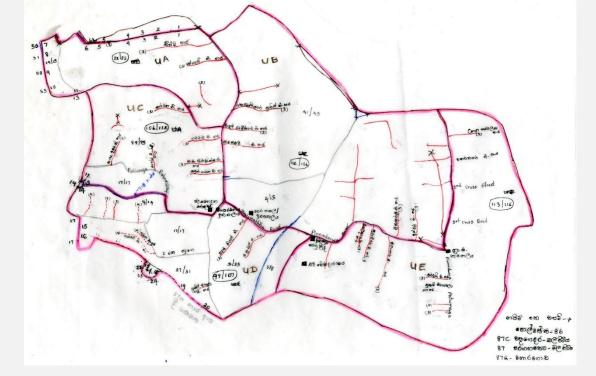
A Census block is,

A small area of land with a set of buildings separated by clear boundaries so that an enumerator can collect information within a specified period of time.

Census blocks were demarcated considering number of census units and easy access to the block

1. Urban	-	100 -	- 120
•			100

- 2. Rural 80 100
- 3. Estate (Rural) 80 100
- 4. Estate (Urban) 80 100





Measures to Increase Accuracy of the Maps

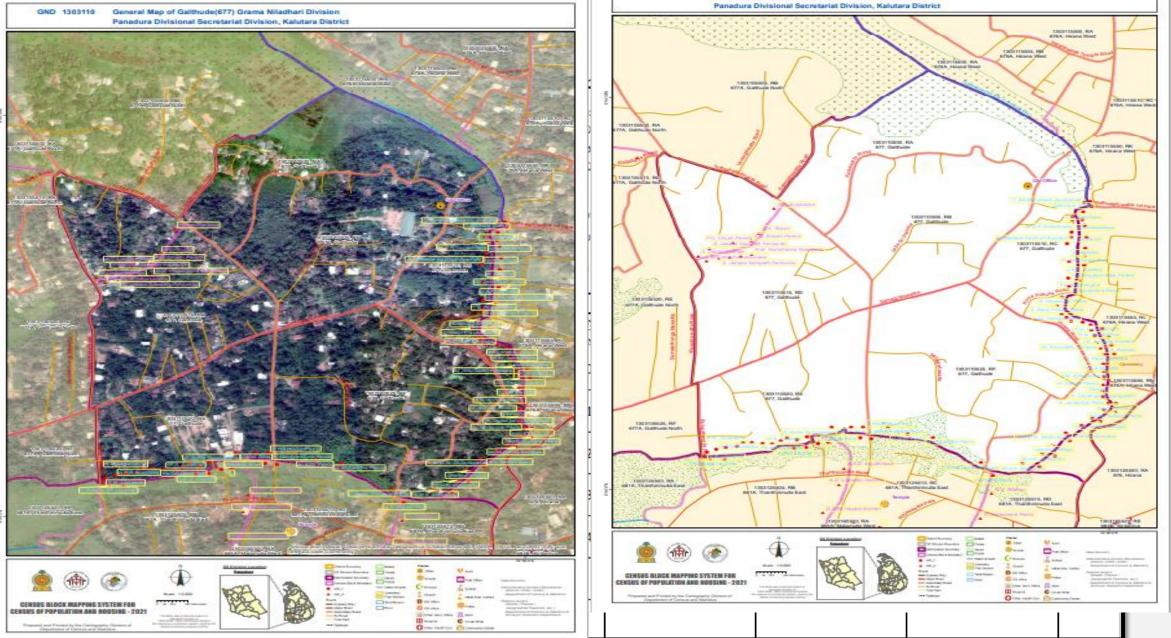
Tested practically satellite image map in the Gonapeenuwala DS division in Galle District.

➢Conducted pre test using all documents and maps in the Kelainiya and Horana DSDs in Gampaha and Kalutara districts respectively.

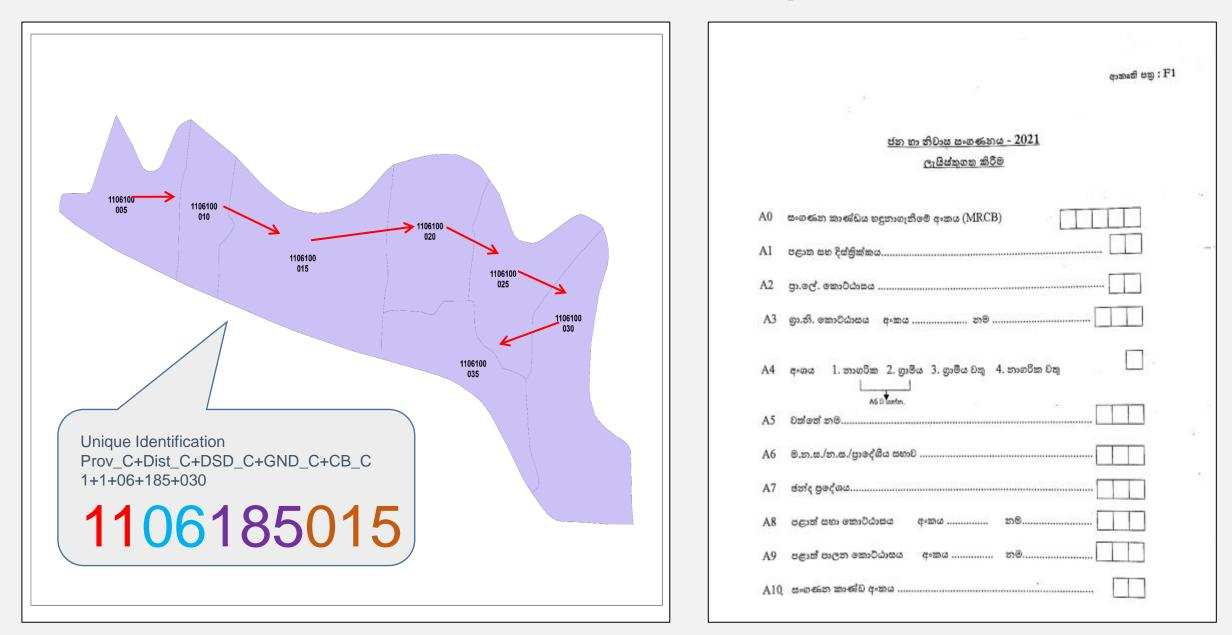
➢Given 3-6 months for checking GND boundaries and demarcating census blocks for improving accuracy level of the maps.

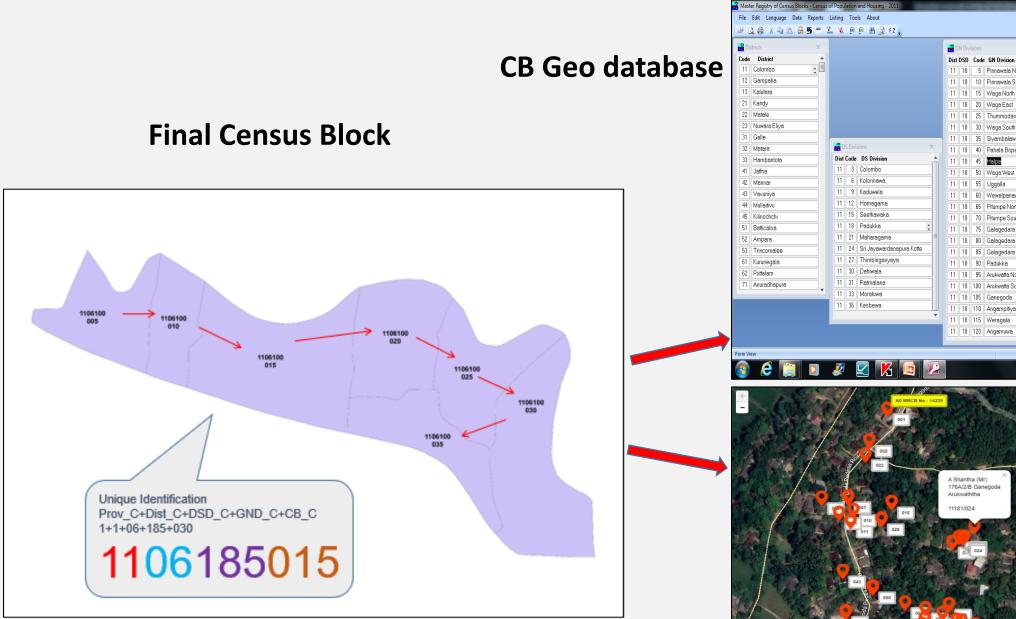
The Format for Unclear GND Boundaries.



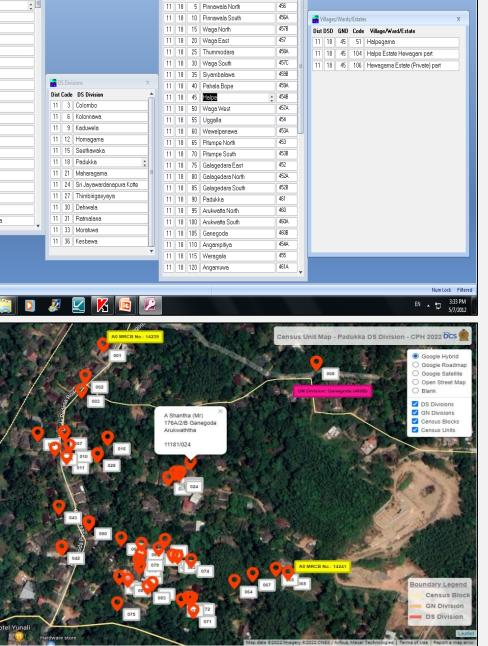


Census Block Codes with Unique Code





HU shape file



GNNo

- 0

Type a question for help

THANK YOU

weerasekarawbmr@gmail.com, +97 776 736288

AL IT I LA

1 1 5